

Rural Settlement Boundary Review DRAFT FOR DISCUSSION Abingdon



Legend

Existing Hamlet Boundary

Preliminary Township Considerations Under Review

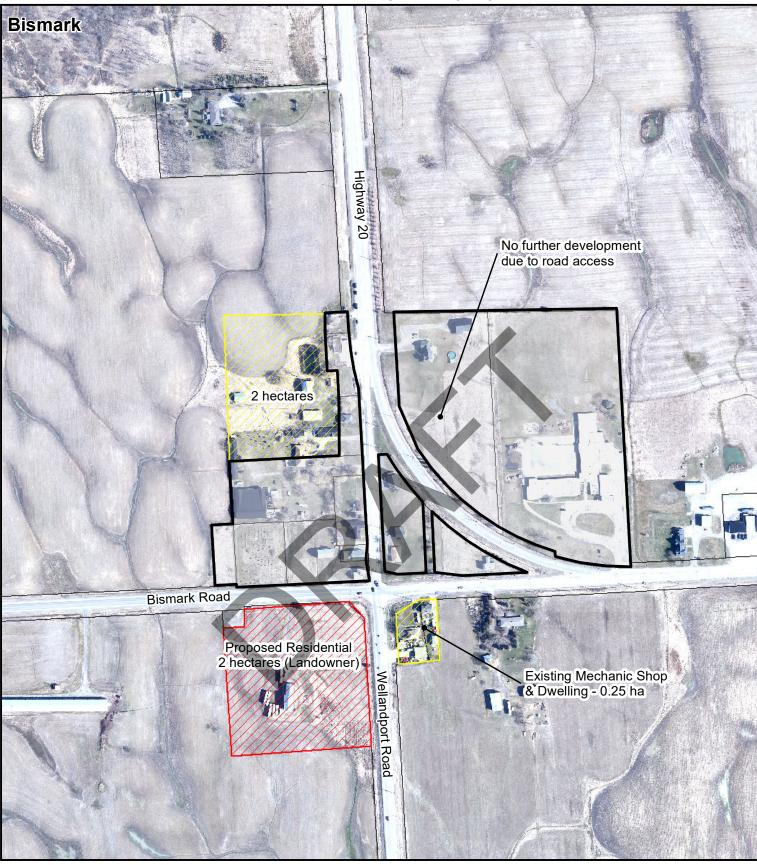
Proposed Expansion - Landowner Request

Underutilized Lands

Vacant Lands

Document Path: X:\wI-GIS\3. Project Mapping\Hamlet Maps\New Hamlet Maps\Abingdon.mxd

Attachment No. 3 to PD-107-2021



Rural Settlement Boundary Review DRAFT FOR DISCUSSION Bismark



Legend

Existing Hamlet Boundary

🕗 Preliminary Township Considerations Under Review

Proposed Expansion - Landowner Request

Underutilized Lands

Vacant Lands

Document Path: X:\wl-GIS\3. Project Mapping\Hamlet Maps\New Hamlet Maps\Bismark.mxd



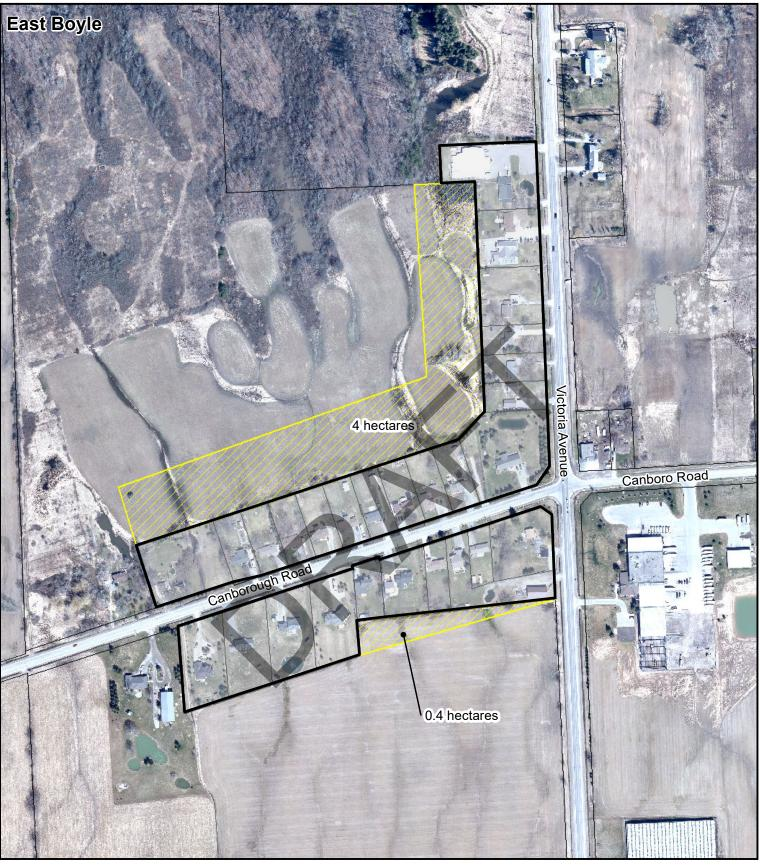
Rural Settlement Boundary Review Draft for Discussion Caistorville



Legend

Existing Hamlet Boundary Preliminary Township Considerations Under Review

- Proposed Expansion Landowner Request
- Underutilized Lands



Rural Settlement Boundary Review DRAFT FOR DISCUSSION East Boyle



Legend

Existing Hamlet Boundary Preliminary Township Considerations Under Review Proposed Expansion - Landowner Request Underutilized Lands

Vacant Lands

Document Path: X:\wl-GIS\3. Project Mapping\Hamlet Maps\New Hamlet Maps\East Boyle.mxd



Rural Settlement Boundary Review DRAFT FOR DISCUSSION Fulton



Legend

Existing Hamlet Boundary

Preliminary Township Considerations Under Review

Proposed Expansion - Landowner Request

Underutilized Lands

Vacant Lands

Document Path: X:\wl-GIS\3. Project Mapping\Hamlet Maps\New Hamlet Maps\Fulton.mxd

Attachment No. 3 to PD-107-2021



Rural Settlement Boundary Review DRAFT FOR DISCUSSION Grassie



Legend

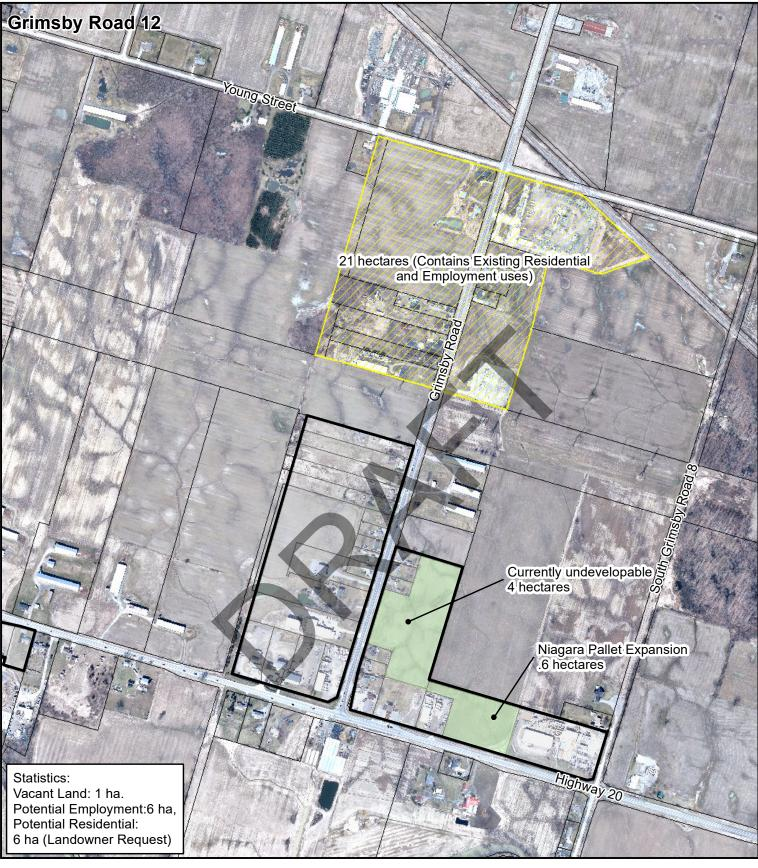
Existing Hamlet Boundary

Preliminary Township Considerations Under Review

Proposed Expansion - Landowner Request

Underutilized Lands

Attachment No. 3 to PD-107-2021



Rural Settlement Boundary Review DRAFT FOR DISCUSSION Grimsby Road 12



Legend

Existing Hamlet Boundary

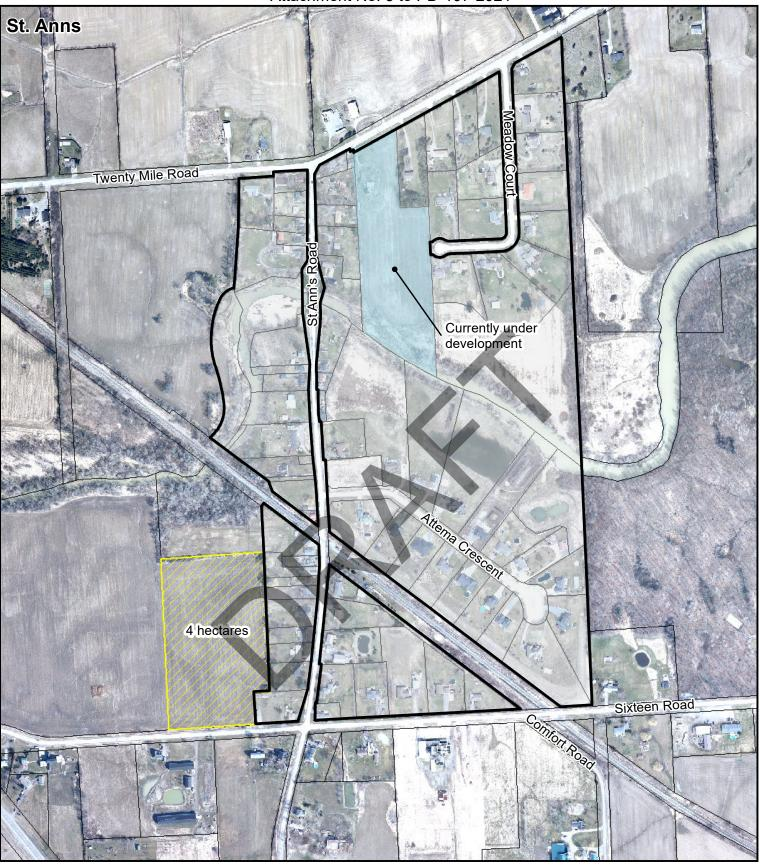
Preliminary Township Considerations Under Review

- Proposed Expansion Landowner Request
- Underutilized Lands

Vacant Lands

Document Path: X:\wI-GIS\3. Project Mapping\Hamlet Maps\New Hamlet Maps\Grimsby Road 12.mxd

Attachment No. 3 to PD-107-2021



Rural Settlement Boundary Review DRAFT FOR DISCUSSION St. Anns



Legend

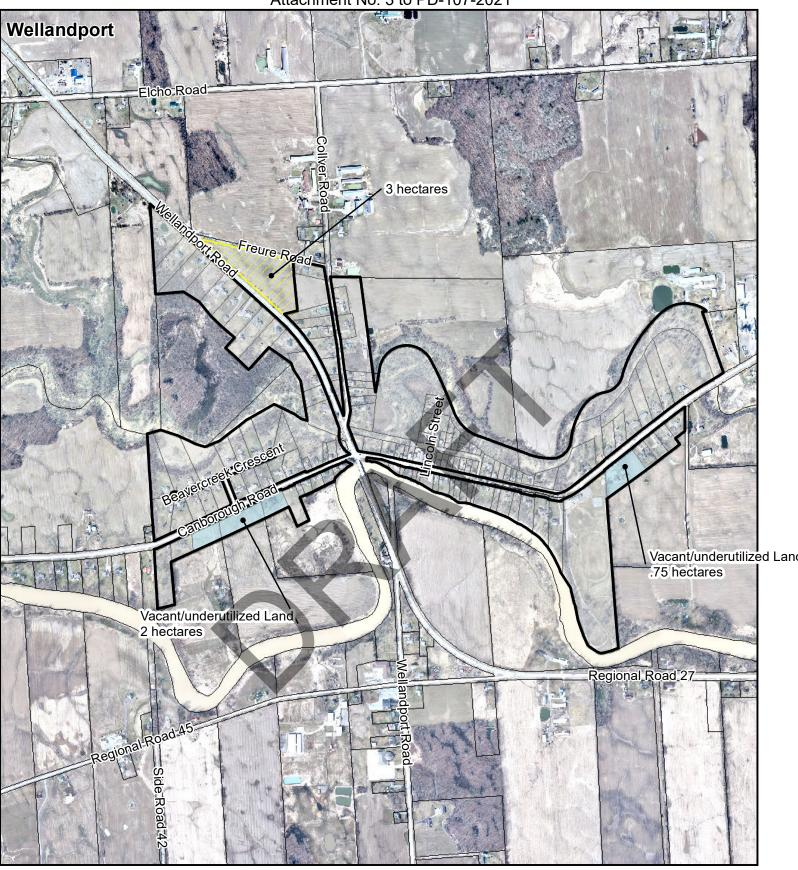
Existing Hamlet Boundary

Preliminary Township COnsiderations Under Review

Proposed Expansion - Landowner Request

Underutilized Lands

Attachment No. 3 to PD-107-2021



Rural Settlement Boundary Review DRAFT FOR DISCUSSION Wellandport



Legend

Existing Hamlet Boundary

Preliminary Township Considerations Under Review

Proposed Expansion - Landowner Request

Underutilized Lands